


STRATIGRAPHIC SETTING OF FOSSIL LOG SITES IN THE MORRISON FORMATION (UPPER JURASSIC) NEAR DINOSAUR NATIONAL MONUMENT, UINTAH COUNTY, UTAH, USA

Douglas A. Sprinkel, Mary Beth Bennis, Dale E. Gray, and Carole T. Gee






Theme Issue An Ecosystem We Thought We Knew— The Emerging Complexities of the Morrison Formation SOCIETY OF VERTEBRATE PALEONTOLOGY Annual Meeting, October 26 – 29, 2016 Grand America Hotel Salt Lake City, Utah, USA



© 2019 Utah Geological Association. All rights reserved.

For permission to copy and distribute, see the following page or visit the UGA website at www.utahgeology.org for information. Email inquiries to GIW@utahgeology.org.



Draw.

This is an open-access article in which the Utah

Geological Association permits unrestricted use,

distribution, and reproduction of text and figures that

are not noted as copyrighted, provided the original

author and source are credited.

GEOLOGY OF THE INTERMOUNTAIN WEST

an open-access journal of the Utah Geological Association ISSN 2380-7601

2019

Edit	tors	UGA Board			
Douglas A. Sprinkel Thomas C. Chidsey, Jr.		October 2018 – September 2019			
Utah Geological Survey 801.391.1977 GIW@utahgeology.org	Utah Geological Survey 801.537.3364 tomchidsey@utah.gov	President-Elect Program Chair Treasurer	Peter Nielsen Leslie Heppler Gregory Schlenker Dave Garbrecht George Condrat	peternielsen@utah.gov lheppler@utah.gov gcsgeoscience@gmail.com garbrechtd@yahoo.com gcondrat@loughlinwater.com	801.537.3359 801.538.5257 801.745.0262 801.916.1911 435.649.4005
Bart J. Kowallis Brigham Young University 801.422.2467 bkowallis@gmail.com	Steven Schamel GeoX Consulting, Inc. 801.583-1146 geox-slc@comcast.net		Paul Inkenbrandt	paulinkenbrandt@utah.gov	801.537.3361
Society of Vertebrate Paleontology		Environmental Affai Geologic Road Sign Historian Outreach Membership Public Education Publications Publicity Social/Recreation	irs Craig Eaton Terry Massoth Paul Anderson Greg Nielson Rick Ford Paul Jewell Matt Affolter Paul Inkenbrandt Paul Inkenbrandt Roger Bon	eaton@ihi-env.com twmassoth@hotmail.com paul@pbageo.com gnielson@weber.edu rford@weber.edu pwjewell@mines.utah.edu gfl247@yahoo.com paulinkenbrandt@utah.gov paulinkenbrandt@utah.gov rogerbon@xmission.com	801.633.9396 801.541.6258 801.364.6613 801.626.6394 801.626.6942 801.581.6636 801.537.3361 801.537.3361 801.942.0533
Editors Kelli C. Trujillo — University of Wyoming John Foster — Utah Field House of Natural History State Park Museum Cary Woodruff — University of Toronto Octavio Mateus — Universidade Nova de Lisboa		AAPG House of Delegates			
		2017–2020 Term	Tom Chidsey	tomchidsey@utah.gov	801.537.3364
		State Mapping Advisory Committe			
		UGA Representative	e Jason Blake	blake-j@comcast.net	435.658.3423
Production Cover Design and Desktop Publishing Douglas A. Sprinkel Cover		Chair	Earthquake Grant Willis	Safety Committe gwillis@utah.gov	801.537.3355
		UGA Website			
West view of the Morrison Formation at Rain- bow Draw. The fossil log horizon is in the green- ish-colored siltstone beds near the center of the photograph. The Cretaceous Cedar Mountain through the Frontier Formations are exposed on the distant ridge. See figure 7 for details. Inset		www.utahgeology.org			
		Webmasters	Paul Inkenbrandt	paulinkenbrandt@utah.gov	801.537.3361
		UGA Newsletter			
		Newsletter Editor	Bill Lund	uga.newsletter@gmail.com	435.590.1338
photo of a fossil log typi	Become a member of the UGA to help support the work of the Association and receive notices for monthly meetings, annual field conferences, and new public				

receive notices for monthly meetings, annual field conferences, and new publications. Annual membership is \$20 and annual student membership is only \$5. Visit the UGA website at www.utahgeology.org for information and membership application.

The UGA board is elected annually by a voting process through UGA members. However, the UGA is a volunteer-driven organization, and we welcome your voluntary service. If you would like to participate please contact the current president or committee member corresponding with the area in which you would like to volunteer.

Utah Geological Association formed in 1970 from a merger of the Utah Geological Society, founded in 1946, and the Intermountain Association of Geologists, founded in 1949. Affiliated with the American Association of Petroleum Geologists.

i



Stratigraphic Setting of Fossil Log Sites in the Morrison Formation (Upper Jurassic) near Dinosaur National Monument, Uintah County, Utah, USA

Douglas A. Sprinkel¹, Mary Beth Bennis², Dale E. Gray², and Carole T. Gee³

¹Utah Geological Survey, PO Box 146100, Salt Lake City, UT 84114, USA; douglassprinkel@utah.gov

²Utah Field House of Natural History State Park Museum, 496 E. Main, Vernal, UT 84078, USA; marybethbennis@utah.gov, daleegr@aim.com

³Institute of Geosciences, Division of Paleontology, University of Bonn, Nussallee 8, 53115 Bonn, Germany; cgee@uni-bonn.de

ABSTRACT

The outcrop belt of the Upper Jurassic Morrison Formation in the northeastern Uinta Basin and southeastern flank of the Uinta Mountains is particularly rich in dinosaurian and non-dinosaurian faunas, as well as in fossil plants. The discovery of several well-preserved, relatively intact, fossil logs at several locations in Rainbow Draw and one location in Miners Draw, both near Dinosaur National Monument (Utah), has provided an opportunity to study the local paleobotany, stratigraphy, and sedimentology of the Morrison Formation in northeastern Utah.

The Morrison Formation in northeastern Utah consists of four members. In ascending chronostratigraphic order, they are the Windy Hill, Tidwell, Salt Wash, and Brushy Basin Members. The lithology (including the presence of glauconite grains) and fossil assemblage of the lower two members (Windy Hill and Tidwell) indicate a marine to marginal marine (coastal plain) depositional environment, whereas the lithology, fossil flora and fauna assemblage of the upper two members (Salt Wash and Brushy Basin) indicate a fluvial–lacustrine depositional environment.

At least 10 fossil log sites in Rainbow Draw have been documented so far, and geologic mapping indicates that the logs and wood all occur in the same stratigraphic interval within the Salt Wash Member, approximately 17 to 27 m above the base of the member. The unit containing the logs and wood is about 11 m thick and consists of very fine to fine-grained sandstone and siltstone with indistinct bedding and no discernible sedimentary features. The logs are siliceous, some have a coaly exterior, and they range in exposed length from 0.5 to 11 m and reach diameters up to 1.1 m. In the Miners Draw area, a single siliceous log is documented in the upper part of the Salt Wash Member within a silty sandstone unit that is 4 m thick; its exposed length is about 6 m. Although the correlation of the Miners Draw log-bearing interval to the interval in Rainbow Draw is uncertain, both units are lithologically similar and both occur in the upper part of the Salt Wash Member. The logs have been identified as araucariaceous conifers that pertain to the same taxon originally described as *Araucarioxylon hoodii* Tidwell et Medlyn 1993 from Mt. Ellen in the Henry Mountains of southern Utah. Concurrent systematic work will prompt a nomenclatural transfer of this species to the genus *Agathoxylon*.

Based on the abundance of large fossil logs and wood in the same stratigraphic interval in Rainbow Draw, we hypothesize that the area was covered by stands of moderately large trees of araucariaceous conifers. The sedimentological evidence suggests that the trees were not transported far from their original site of growth before they were deposited in a low-energy floodplain environment.

Citation for this article.

Sprinkel, D.A., Bennis, M., Gray, D.E., and Gee, C.T., 2019, Stratigraphic setting of fossil log sites in the Morrison Formation (Upper Jurassic) near Dinosaur National Monument, Uintah County, Utah, USA: Geology of the Intermountain West, v. 6, p. 61–76.

 $[\]ensuremath{\textcircled{}^\circ}$ 2019 Utah Geological Association. All rights reserved.

For permission to use, copy, or distribute see the preceeding page or the UGA website, www.utahgeology.org, for information. Email inquiries to GIW@utahgeology.org.

INTRODUCTION

The Upper Jurassic Morrison Formation is a spectacular and easily recognizable formation across the Colorado Plateau, and is distinctive because of its array of rainbow-colored mudstone, siltstone, and sandstone beds that typically form a "badlands" landscape. In northeastern Utah, it is well-exposed along the south flank of the Uinta Mountains (figure 1) and around Split Mountain and the Yampa and Blue Mountain Plateaus in and around Dinosaur National Monument (figure 2). The Morrison gained its fame from the discovery of well-preserved dinosaur bones on the south flank of Split Mountain in August 1909 by Earl Douglass, a paleontologist with the Carnegie Museum of Pittsburgh (Douglass, 2009). Subsequent development of the Carnegie Quarry (figure 2) produced a rich and diverse dinosaur assemblage (Elder, 1999; Engelmann, 1999; Turner and Peterson, 1999; Chure and others, 2006; Carpenter, 2013). In addition to dinosaurs, the Morrison has produced other vertebrate fossils (e.g., pterosaurs, crocodylomorphs, and mammals), invertebrate fossils, and fossil insects (Engelmann, 1999; Evans and Chure, 1999; Hasiotis, 2004; Chure and others, 2006). Fossil wood is also commonly found in the Morrison Formation, but it is mostly scrappy pieces preserved in channel sandstone

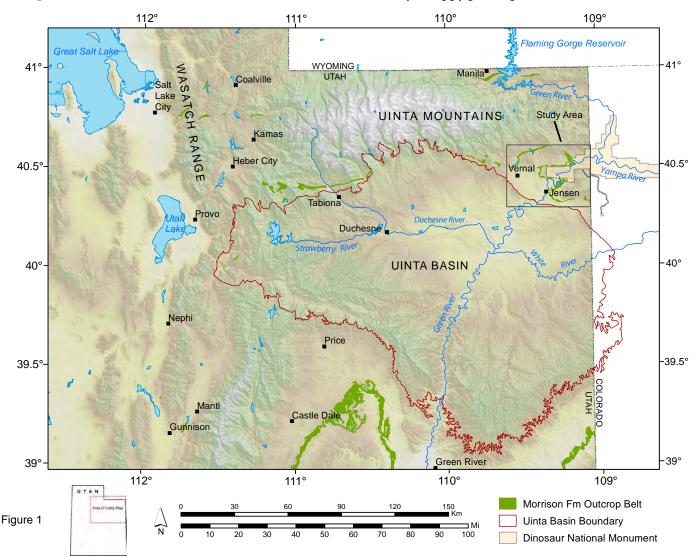


Figure 1. Regional map showing the Morrison Formation study area in the eastern Uinta Mountains of northeastern Utah, USA. Morrison outcrop locations from Hintze and others (2000).

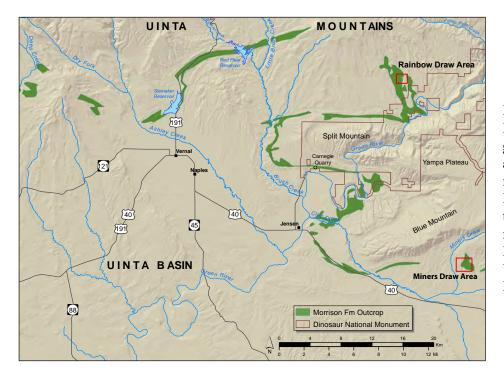


Figure 2. Map showing the Morrison Formation outcrop belt (marked in green) in and around Dinosaur National Monument and the location of the renowned Carnegie Quarry. The Miners Draw area is south of the Blue Mountain Plateau and Rainbow Draw is due north of Dinosaur National Monument. Both areas are east of the city of Vernal, Utah. Morrison outcrop locations from Hintze and others (2000).

and conglomeratic depositional units in the Salt Wash and Brushy Basin Members (Engelmann, 1999; Gee and others, 2014). In some places, the Morrison contains fossil logs of varying sizes, which occur as solitary logs or in clusters (Gee, unpublished data). Engelmann (1999) surveyed several National Park Service units in Utah and surrounding states and documented 34 sites where log segments a few meters in length were found in the Morrison Formation. He described one site at Dinosaur National Monument as "...a large area covered by silicified logs of considerable diameter, possibly a log jam" (Engelmann, 1993). Escalante Petrified Forest State Park, near the town of Escalante in south-central Utah, is another location with a concentration of fossil logs in the Morrison Formation. These silicified (agatized) logs occur in a conglomerate bed in the upper part of the Brushy Basin Member (Morgan and others, 2012). Many other unpublished sites in Utah had concentrations of fossil logs in the Morrison, but many of these sites have been picked clean over the years by collectors (James Kirkland, Utah Geological Survey, verbal communication, March 2018).

A reconnaissance paleontological survey of the Morrison Formation by Mary Beth Bennis and Dale Gray (Utah Field House of Natural History State Park Museum) on Bureau of Land Management lands east of Vernal, Utah, and outside Dinosaur National Monument, identified two areas that have large, relatively intact, and well-preserved fossil logs. One area is located south of Blue Mountain Plateau near Miners Draw, and the other area is north of Dinosaur National Monument in Rainbow Draw (figure 2). The Rainbow Draw area is of particular importance because it contains a concentration of as many as 11 logs in a relatively small area (240,000 m² or about 60 acres).

The Miners Draw site is located in an unnamed tributary of Miners Draw (figure 2) where a single log was found at the base of a Morrison Formation slope (figure 3). The Rainbow Draw area is located northeast of Vernal and north of Dinosaur National Monument (figure 2). There, 10 fossil logs were discovered in beds in the area. The logs are concentrated into two groups within the 60-acre surveyed area. In each group, the fossil logs were somewhat dispersed, except for one site in the western group with a cluster of three large logs (site 3). It is unclear if this cluster of logs represents three individual trees or if it represents only one tree trunk that has broken into segments that have moved downslope. All fossil logs in the Miners Draw and Rainbow Draw areas were found in the Salt Wash Member of the Morrison Formation, but it was not clear at the time of the survey if the logs were at the same stratigraphic horizon



Figure 3. Fossil log site in the Miners Draw area in the upper Salt Wash Member of the Morrison Formation (Jms). The Brushy Basin Member of the Morrison Formation is divided into a lower banded unit (Jmbl) and an upper gray unit (Jmbu). The Buckhorn Conglomerate of the Cedar Mountain Formation (Kcb) caps the Morrison Formation. The yellow dashed line represents the upper part of the Trail Creek measured section. Blue Mountain Plateau is the highland in the distance. View to the northwest.

or if they were merely preserved in strata of similar depositional environments. Subsequent visits to both areas were made to measure the logs, collect hand samples for paleobotanical analysis, and describe and measure Morrison Formation sections. Geologic mapping was conducted in the field on aerial photographs and imagery to help trace member contacts and key beds. The purpose of this study is to describe the Morrison Formation strata, especially those related to the fossil logs, and to place the logs within a stratigraphic framework for the interpretation of the depositional environment of the log-bearing intervals at both locations.

GEOLOGIC SETTING OF THE FOSSIL LOG SITES

The Miners Draw and Rainbow Draw areas are situated along the flanks of highlands—Blue Mountain Plateau, Yampa Plateau, and Split Mountain—that formed during the Laramide uplift of the Uinta Mountains (figure 2) (Stone, 1993; Gregson and others, 2010). The highlands rose mostly along high-angle reverse faults, Miners Draw fault to the south and Island Park fault to the north. The formations within the highlands were folded into a series of monoclines and asymmetrical anticlines (Hansen and others, 1983; Hansen, 1986; Sprinkel, 2006, 2007). The bedrock stratigraphy in the Miners Draw and Rainbow Draw areas include (in ascending chronostratigraphic order) the Upper Jurassic Stump and Morrison Formations, the Lower Cretaceous Cedar Mountain and Dakota Formations, and the Upper Cretaceous Mowry and Frontier Formations. In the Miners Draw area, the formations wrap around a gently plunging anticlinal nose that is faulted on the north limb (figure 4). Three partial stratigraphic sections were measured to produce a composite section from the top of the Stump Formation to the base of the Cedar Mountain Formation because of the distance between the exposed base and top of the Morrison Formation and stratigraphic position of the fossil logs. Key marker beds were used to offset between the section segments. In Rainbow Draw, the formations generally dip less than 20° southwest, although the Morrison Formation is very gently folded into a broad, low-amplitude syncline (figure 5).

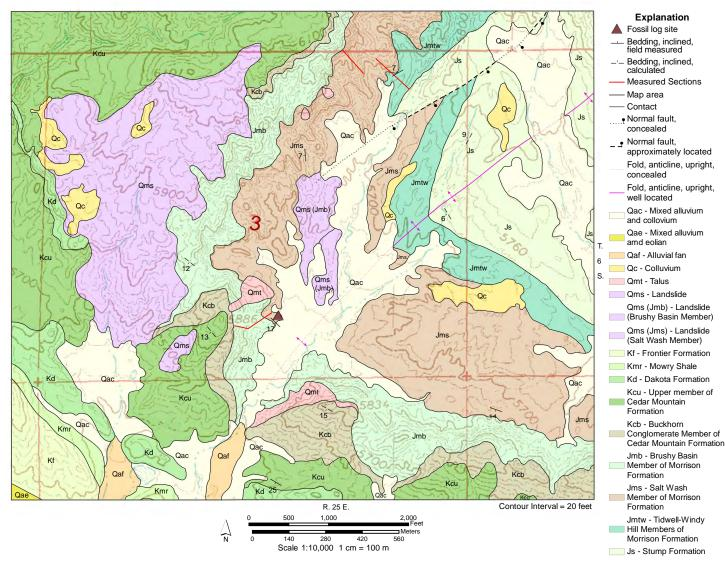


Figure 4. Geologic map of the Miners Draw area fossil log site. The Morrison Formation overlies the Stump Formation and underlies the Buckhorn Conglomerate Member of the Cedar Mountain Formation. The Morrison includes the Windy Hill, Tidwell, Salt Wash, and Brushy Basin Members. We further divided the Brushy Basin Member into a lower banded unit and an upper gray unit. We measured the members of the Morrison in three sections at Blue Mountain; the Windy Hill to the lower banded member is in the northeast part of the map area, whereas the top of the Salt Wash Member, the lower banded and upper gray unit of the Brushy Basin are in an offset section in the southwest part of the map area because of folding, faulting, and landslides. The fossil log site occurs in the upper part of the Salt Wash Member, about 17 m below the Brushy Basin Member, along the southwest offset measured section.

MORRISON FORMATION STRATIGRAPHY

The Morrison Formation in northeastern Utah consists of four members. In ascending chronostratigraphic order, they are the Windy Hill, Tidwell, Salt Wash, and Brushy Basin Members. The Windy Hill Member is composed of siltstone, mudstone, and thin-bedded rippled limestone that ranges from 4 to 20 m thick (figures 6A and 6B), and the invertebrate fossil assemblage and glauconite grains indicate marine deposition (Turner and Peterson, 1999). The Tidwell Member is composed of cross-bedded and rippled siltstone and sandstone, and thin shale beds (figure 6C). Marine

Stratigraphic Setting of Fossil Log Sites in the Morrison Formation (Upper Jurassic) near Dinosaur National Monument, Uintah County, Utah, USA Sprinkel, D.A., Bennis, M., Gray, D.E., and Gee, C.T.

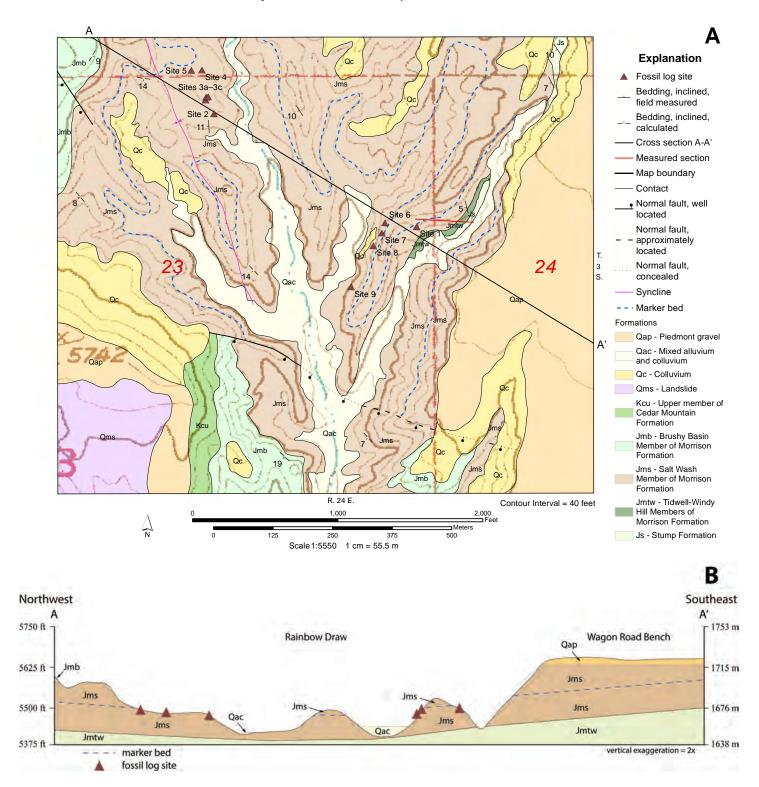


Figure 5. (A) Geologic map and (B) cross section of the Rainbow Draw area fossil log sites. The Morrison Formation overlies the Stump Formation and underlies the Cedar Mountain Formation in Rainbow Draw. In the mapped area, the Morrison includes the Windy Hill, Tidwell, Salt Wash, and Brushy Basin Members. The fossil log sites are concentrated in two groups on separate ridges. Both groups of logs occur in light-colored, fine-grained sandstone and siltstone below a mostly reddish-colored siltstone that was used as a marker bed (blue dashed line).

Geology of the Intermountain West



Figure 6. Photographs of lower members of the Morrison Formation and contacts within the study area. (A) The Windy Hill Member of the Morrison Formation (Jmw) overlies the Stump Formation (Js) and underlies the Tidwell Member on the north flank of Split Mountain. The Windy Hill is composed of siltstone, mudstone, and thin-bedded rippled limestone. (B) Rippled limestone in the Windy Hill Member on the north flank of Split Mountain. (C) Contact between the Tidwell and Salt Wash Members of the Morrison Formation near the measured section in Rainbow Draw. (D) Example of the botryoidal chert commonly found near the base of the Tidwell Member. Specimen collected south of the Green River between Split Mountain and Blue Mountain Plateau.

fossil dinoflagellate tests were recovered from the Tidwell Member near Dinosaur National Monument, and some glauconitic sandstone occurs as well (Turner and Peterson, 1999). The Tidwell also contains abundant pinkish-colored botryoidal chert (figure 6D) (also referred to as "welded chert") near or at the base of the member, which has been recognized throughout the region (King and Merriam, 1969; Peterson, 1980). A marginal marine to coastal plain (supralittoral) depositional environment is indicated for the Tidwell Member in northeastern Utah (Turner and Peterson, 1999), but it may be somewhat fluvial near the top as indicated by the bioturbated and mottled beds (appendix). The Tidwell Member in northeastern Utah ranges from 9 to 17 m thick. The Salt Wash Member is composed of interbedded sandstone, siltstone, and mudstone with some beds of channel-form pebble sandstone, as well as conglomerate that ranges from 75 to 80 m thick (figure 7A). The Salt Wash was deposited in a fluvial system (Peterson, 1980; Turner and Peterson, 1999, 2004). The capping Brushy Basin Member is composed of a lower banded unit of siltstone, silty sandstone, and clay-rich mudstone (about 12 to 16 m thick) as well as an upper gray unit of predominately popcorn-weathering mudstone (about 70 to 88 m thick) and ranges from 82 to 104 m thick (figures 3 and 7B). The Brushy Basin Mem-

Geology of the Intermountain West




Figure 7. Photographs of the Salt Wash and Brushy Basin Members of the Morrison Formation. (A) Salt Wash Member near the measured section at Miners Draw showing varicolored siltstone beds and the brownish-gray channel sandstone beds; view to the northeast. (B) View of the Salt Wash and Brushy Basin Members from near the top of the measured section at Rainbow Draw; view to the west. The yellow arrow points to the fossil log-bearing interval, which is overlain by the reddish-colored marker bed. The Brushy Basin is divided into a lower banded unit and an upper gray unit. The Cretaceous Cedar Mountain through the Frontier Formations are exposed on the distant ridge.

ber was deposited in a fluvial-lacustrine environment (Turner and Peterson, 1999, 2004) with significant input of volcanic ash (Turner and Fishman, 1991; Christiansen and others, 2015).

The Morrison Formation overlies the Stump Forma-

tion throughout northeastern Utah. The nature of the contact between the Stump and Morrison is complex, however. Conventional thinking is that the contact in northeastern Utah is unconformable (the J-5 unconformity of Pipiringos and O'Sullivan [1978]), similar to ex-

posures in east-central Utah where the Tidwell Member of the Morrison unconformably overlies the Summerville and older formations (Peterson, 1988). However, Turner and Peterson (1999) noted that the J-5 surface is unconformable in some areas and conformable in others. Other workers in northeastern Utah showed the boundary as conformable in the eastern Uinta Mountains and Uinta Basin (e.g., Currie, 1998; Bilbey and others, 2005). Our examination of the contact in the Miners Draw and Rainbow Draw areas indicates that it appears to be gradational and conformable.

The Upper Jurassic Morrison Formation is unconformably overlain by the Lower Cretaceous Cedar Mountain Formation. Picking the contact between the two formations can be difficult, despite being an unconformity (K-1), because their similar lithologies are easily weathered to clay flats or clay-covered slopes. Lithostratigraphic, biostratigraphic, and chemostratigraphic criteria are emerging that will help identify the contact (see Cifelli and others, 1997; Kirkland and others, 1999, 2003, 2011, 2016; Ludvigson and others, 2003, 2015; Greenhalgh and Britt, 2007; Kirkland, 2007; Kirkland and Madsen, 2007; Sprinkel and others, 2012). For example, the basal unit of the Cedar Mountain Formation can include the Buckhorn Conglomerate Member, a cobble and boulder conglomerate that varies in thickness and typically forms a resistant cliff above the Morrison Formation (Stokes, 1952; Kirkland and others, 2016), as it does in the Miners Draw area (figure 8A). Where the Buckhorn Conglomerate is missing, the basal bed of the Cedar Mountain Formation is typically mottled, yellowish-orange, chert-pebble-bearing mudstone that underlies the first Cedar Mountain calcrete bed (Sprinkel and others, 2012; Kirkland and others, 2016), as it is in the Rainbow Draw area (figure 8B).

STRATIGRAPHY OF THE FOSSIL LOG SITES

Sections of the Morrison Formation were measured at the Miners Draw and Rainbow Draw areas to describe beds and place the fossil log sites in stratigraphic and sedimentological context. At the Miners Draw area, several sections were measured to capture the entire Morrison Formation (Windy Hill, Tidwell, Salt Wash, and Brushy Basin Members) and the stratigraphic horizon of the fossil log site because distance between base and top of the Morrison is large and complicated by being exposed on the nose of a southwest-plunging anticline (figure 4). The contact between the lower banded and upper gray units of the Brushy Basin Member was used to trace around the Miners Draw area to the fossil log site. The section measured at Rainbow Draw included the Windy Hill, Tidwell, and part of the Salt Wash Members; the Salt Wash Member was measured only through the fossil log-bearing unit to a light greenish- to reddish-colored siltstone marker unit, which was overlain by a light-gray sandstone unit that capped the ridge. This distinctive marker unit was mapped and used to correlate between the two groups of fossil logs sites within the Rainbow Draw area.

Salt Wash Member at the Miners Draw Area

The Salt Wash Member at Miners Draw consists of fine- to coarse-grained, cross-bedded sandstone with some conglomeratic sandstone and conglomerate beds, silty sandstone, and siltstone (figure 9). The coarse-grained sandstone, conglomeratic sandstone, and conglomerate beds are mostly shades of brownish gray. The fine-grained and silty sandstone beds are light brownish-gray to greenish gray and medium reddish-brown. The siltstone beds are greenish gray to dark reddish-brown, somewhat clayey, and have a pseudo popcorn-weathering appearance. Black and orange-colored accessory grains are common in the sandstone beds. The coarser grained beds typically form resistant ledges and may include fossil wood and bone fragments, whereas the finer grained beds tend to be slope forming (appendix). The fossil log-bearing interval at Miners Draw is light greenish-gray to brownish-gray, silty to very fine grained sandstone that is slightly clay rich with indistinct bedding and no discernable sedimentary features. The interval is weakly cemented and poorly exposed but the log weathers out in relief. The interval is 4.3 m thick and the fossil log occurs 3.0 m above the base of the unit and 7.8 m below the top of the Salt Wash Member (figure 3). The fossil log is about 6 m long and its long axis is oriented east-west (see Gee and others, 2019, for additional log dimensions).


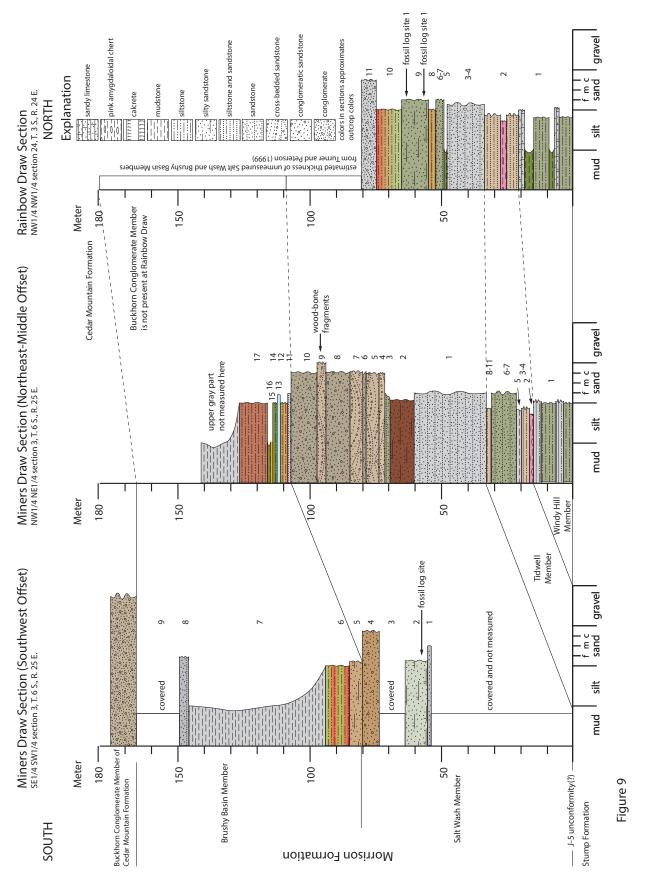


Figure 8. The Lower Cretaceous Cedar Mountain Formation unconformably overlies the Brushy Basin Member of the Morrison Formation. (A) In the Miners Draw area, the Buckhorn Conglomerate Member of the Cedar Mountain (conglomerate boulder in the foreground) makes it easy to locate the contact between the two formations; view to the northeast. (B) In many places, the contact between the Morrison and Cedar Mountain Formations is difficult to locate where the Buckhorn Conglomerate Member is missing. Here the contact (white line) is placed at a chert-pebble, mottled, yellowish-orange mudstone that underlies the first Cedar Mountain calcrete bed. Photograph taken south of U.S. Highway 40 between Steinaker and Red Fleet Reservoirs; view to the northeast.

Salt Wash Member in the Rainbow Draw Area

The Salt Wash Member in Rainbow Draw consists of very fine to fine-grained sandstone, some medium-

to coarse-grained sandstone, siltstone, and mudstone (figure 9; appendix). The sandstone beds are very light gray and light to medium greenish-gray and are medium to thin bedded and tabular with small-scale planar



Geology of the Intermountain West

2019 Volume 6

to measured section units in appendix.

Figure 9. Stratigraphic sections measured in the Miners Draw and Rainbow Draw areas showing the fossil log-bearing intervals. Label numbers refer

cross-beds and some ripple laminations. The siltstone beds are light to medium greenish-gray and mottled reddish-brown, whereas the mudstone beds are dark greenish-gray, somewhat clayey, slightly micaceous, and fissile.

The fossil logs are concentrated in two groups. The measured section of the Salt Wash Member began at the eastern group of logs along a small drainage that contains the top of the Stump Formation to the top of a ridge where the fossil log-bearing interval and the overlying marker bed are exposed (figure 5A). The fossil log-bearing interval along the measured section is light to medium greenish-gray, very fine to fine-grained, friable sandstone and siltstone with indistinct bedding and no discernable sedimentary structures. The interval is generally slope forming and has fossil wood fragments scattered on the slope. The fossil log along the measured section at site 1 is 11 m in length, moderately well exposed, and fairly intact (figure 10). The log-bearing interval is 10.8 m thick, and the fossil log occurs 1.9 m below the base of the overlying marker bed and 29.7 m above the base of the Salt Wash Member (figure 9). A short fossil log is located a short distance along strike of the measured section. That log occurs about 2 m above the base of the Salt Wash Member. Other fossil log sites of the eastern group are along the ridge within the log-bearing interval. These sites were also in the light to medium greenish-gray, very fine to fine-grained, friable sandstone and siltstone at slightly varying stratigraphic levels within the interval, except the logs at site 9 (see figure 5A). The log at site 9 is about 10 to 12 m lower than the other logs on the ridge. The only other fossil log measured in the eastern group is at site 7 (see figure 5A) where it is partially exposed in the hillside, is slightly more than 0.5 m in length, and has a convoluted wood grain on its surface.

The western group of logs is located along a low ridge about 500 m northwest of the eastern group. No sections were measured through the western group, but detailed geologic mapping and comparison of the stratigraphy indicates that the log-bearing interval in the western group occurs in the same stratigraphic interval as the eastern group (figure 5). As in the eastern group, the log-bearing interval in the western group is light to medium greenish-gray, very fine to fine-grained, fria-



Figure 10. Fossil log at site 1 in Rainbow Draw (see figure 5A). This fossil log occurs along the measured section in the Salt Wash Member of the Morrison Formation. The fossil log-bearing interval is a light to medium greenish-gray, very fine to fine-grained, friable sandstone and siltstone with indistinct bedding and no discernable sedimentary structures. The log is 11 m in length and is oriented east–west; view is to the east.

ble sandstone and siltstone with indistinct bedding and no discernable sedimentary structures. The measured lengths of the fossil logs range from about 1.3 to 2.3 m, with diameters ranging from 0.5 to 1.1 m.

All sites within each group contain a single log, with the exception of site 1 (eastern group), which has two closely spaced logs, and site 3 (western group), which has multiple closely spaced log segments. The log segments at site 3 may represent multiple logs or a single log that has moved downslope because of erosion and broken apart. The measured azimuths of the long axis of the fossil logs in Rainbow Draw area indicate that they are randomly oriented.

GENERAL DESCRIPTION OF THE FOSSIL WOOD

Only a basic description of the fossil logs is presented here because a detailed description is being made by Gee and others (2019). The fossil logs in both the Miners Draw and Rainbow Draw areas are shades of light to medium brown in color and siliceous, and some have a

coaly exterior (figure 11). The logs are large, mostly intact and have exposed lengths that range from 0.5 to 11 m and diameters up to 1.1 m. The fossil logs have been compressed somewhat due to compaction or have been unevenly abraded so that they have a long and short diameter (figure 12). The logs are well preserved and can be identified to species level from thin sections made from hand samples collected from both areas. The fossil logs have been identified as conifers that pertain to the same taxon originally described as *Araucarioxylon hoodii* Tidwell et Medlyn 1993 in the family Araucariaceae from Mt. Ellen in the Henry Mountains of southern Utah (Gee and others, 2019). Concurrent systematic work will prompt a nomenclatural transfer of this species to the genus *Agathoxylon* (Gee and others, 2019).

DISCUSSION

The fossil logs in both the Miners Draw and Rainbow Draw areas occur in the Salt Wash Member of the Morrison Formation. The single fossil log at Miners Draw is found in a silty to very fine grained, slightly clay-rich sandstone, which is 4.3 m thick and located 17 m below the base of the Brushy Basin Member. Unfortunately, the base of the Salt Wash Member is not exposed at the fossil log site, but the Salt Wash is 78 m thick in the section measured to the northeast. Similarly, we have mapped all the fossil log sites in the Rainbow Draw area to a single log-bearing interval, a very fine to fine-grained sandstone and siltstone having indistinct bedding and no discernable sedimentary features (lithologically like the Miners Draw interval) that is 10.8 m thick. Most fossil logs are found in the upper part of the log-bearing interval, but logs are near the base of the interval as well, indicating that the entire interval may contain logs. We did not measure the entire Salt Wash Member at Rainbow Draw, but Turner and Peterson (1999) indicated that this member in Rainbow Draw is about 80 m thick. Our measured thickness to the top of the log-bearing interval is 31.5 m, and we calculate the thickness of the remaining Salt Wash, from the top of the log-bearing interval to the base of the Brushy Basin, to be about 40 m thick. Thus, the measured and calculated thickness of the Salt Wash is about 72 m, which would place the log-bearing interval just below the



Figure 11. The fossil logs in both the Miners Draw and Rainbow Draw areas are shades of light to medium brown and mostly siliceous; some have a coaly preservation. (A) Typical log in the Rainbow Draw area; view to the north. (B) Example of wood with a coaly material; note the black organic matter.

middle of the Salt Wash Member. Though we may be inclined to correlate the log-bearing intervals at Miners Draw and Rainbow Draw as the same stratigraphic horizon because the strata of all sites are lithologically very similar, the log-bearing interval at Miners Draw seems to be stratigraphically higher in the section and probably does not correlate to the interval at Rainbow Draw.

The Salt Wash Member was deposited in a large flu-



Figure 12. The fossil logs are large and mostly intact, range in exposed length from 0.5 to 11 m, and reach diameters of as much as 1.1 m. The fossil logs have been abraded so that they have a longer and a shorter diameter. The logs are well preserved and can be identified to the species level from thin sections made from hand samples (see Gee and others, 2019) collected from the Rainbow Draw and Miners Draw areas (under permit from Bureau of Land Management).

vial floodplain system of mostly meandering and braided channels, migrating bar sand, and fine-grained overbank deposits (Peterson and Roylance, 1982; Turner and Peterson, 2004; Kjemperud and others, 2008). Both high- and low-energy deposition is indicated by the range in grain sizes. Much of the fossil wood found in the Salt Wash Member occurs in channel sandstone and conglomeratic sandstone beds, but the fossil logs in the Miners Draw and Rainbow Draw areas are in an interval of very fine to fine-grained sandstone and siltstone beds that lack any discernable sedimentary structures. We interpret the log-bearing intervals as overbank deposits in the floodplain depositional environment. In addition, we speculate that the fossils logs may not have been transported far from their growth locations because of the fine-grained and structureless strata in which they are preserved. We are uncertain if the logs were transported by low-energy currents during a period of flooding or if the trees were toppled by a highwind event. The concentration of fossil logs into two

groups in Rainbow Draw suggests that there may have been at least two stands of conifers in this area, if not a larger forest of moderately tall trees.

SUMMARY

Although scraps of fossil wood are commonly found in the Morrison Formation, large fossil logs occur in both the Salt Wash and Brushy Basin Members in northeastern Utah near Dinosaur National Monument. In Rainbow Draw, the fossil logs occur in the middle of the Salt Wash Member based on its measured and calculated thickness. The log-bearing interval is a very fine to fine-grained sandstone and siltstone that lacks sedimentary features, suggesting the logs are preserved in floodplain overbank deposits. The fossil log at Miners Draw is preserved in similar strata in the upper part of the Salt Wash Member and is thought to be deposited in the same depositional environment as the logs in Rainbow Draw. The log-bearing intervals at Miners Draw and Rainbow Draw seem to be at two different stratigraphic horizons and do not correlate with one another. The nature of the sediments in which they are encased suggests that the logs did not travel far from their growth locations, but we are uncertain if the fossil logs were transported by low-energy currents or by some other mechanism. Paleobotanical study of samples collected from both sites indicate the logs pertain to conifers of the family Araucariaceae.

ACKNOWLEDGMENTS

We would like to thank the Utah Geological Survey for their support during this project. We also thank Steve Sroka (Utah Field House of Natural History State Park Museum) for his assistance in measuring the fossil logs in Rainbow Draw. Thanks also go to the reviewers, John Foster (Museum of Moab), Grant Willis and Stephanie Carney (both Utah Geological Survey), for their constructive comments and suggestions to improve the manuscript and figures. Finally, we are grateful to ReBecca Hunt-Foster (Utah Bureau of Land Management, Canyonlands District) for permission to collect the hand samples of fossil wood for analysis, and Lisa Baldwin (Dinosaur National Monument) for providing the internal paleontological resources report.

REFERENCES

- Bilbey, S.A., Mickelson, D.L., Hall, E.J., Kirkland, J.I., Madsen, S.K., Blackshear, B., and Todd, C., 2005, Vertebrate ichnofossils from the Upper Jurassic Stump to Morrison transition— Flaming Gorge Reservoir, Utah, *in* Dehler, C.M., Pederson, J.L., Sprinkel, D.A., and Kowallis, B.J., editors, Uinta Mountain geology: Utah Geological Association Publication 33, p. 111–123.
- Carpenter, K., 2013, History, sedimentology, and taphonomy of the Carnegie Quarry, Dinosaur National Monument, Utah: Annals of Carnegie Museum, v. 81, no. 3, p. 153–232.
- Chure, D.J., Litwins, R., Hasiotis, S.T., Evanoff, E., and Carpenter, K., 2006, The fauna and flora of the Morrison Formation—2006, *in* Foster, J.R., and Lucas, S.G., editors, Paleontology and geology of the Upper Jurassic Morrison Formation: New Mexico Museum of Natural History and Science 36, p. 233–249.
- Christiansen, E.H., Kowallis, B.J., Dorias, M.J., Hart, G.L., Mills, C.N., Pickard, M., and Parks, E., 2015, The record of volcanism in the Brushy Basin Member of the Morrison Formation—implications for the Late Jurassic of western North America, in Anderson, T.H., Didenko, A.N., Johnson, C.L., Khanchuk, A.I., and MacDonald, J.H., Jr., editors, Late Jurassic margins of the Laurasia—a record of faulting accommodating plate rotation: Geological Society of America Special Paper 513, p. 399–439.
- Cifelli, R.L., Kirkland, J.I., Weil, A., Deino, A.L., and Kowallis, B.J., 1997, High precision ⁴⁰Ar/³⁹Ar geochronology and the advent of North America's Late Cretaceous terrestrial fauna: Proceedings of the National Academy of Sciences, v. 94, p. 11,163– 11,167.
- Currie, B.S., 1998, Upper Jurassic–Lower Cretaceous Morrison and Cedar Mountain Formations, NE Utah-NW Colorado—relationships between nonmarine deposition and early Cordilleran foreland basin development: Journal of Sedimentary Research, v. 68, no. 4, p. 632–652.
- Douglass, G.E., 2009, Speak to the Earth and it will teach you—the life and times of Earl Douglass, 1862–1931: Charleston, South Carolina, BookSurge Publishing, 468 p.
- Elder, A.S., 1999, The history of Dinosaur National Monument's Douglass Quarry—the Park Service years, *in* Gillette, D.D., editor, Vertebrate paleontology in Utah: Utah Geological Survey Miscellaneous Publication 99-1, p. 71–76.
- Engelmann, G.F., 1993, Paleontological survey of the Jurassic Morrison Formation in Dinosaur National Monument: National Park Service Contract No. CA-1463-5-0001, 33 p.
- Engelmann, G.F., 1999, Stratigraphic and geographic distribution of fossils in the upper part of the Upper Jurassic Morrison Formation of the Rocky Mountain region, *in* Gillette, D.D., editor, Vertebrate paleontology in Utah: Utah Geological Survey Miscellaneous Publication 99-1, p. 115–120.

- Evans, S.E., and Chure, D.J., 1999, Upper Jurassic lizards from the Morrison Formation of Dinosaur National Monument, Utah, *in* Gillette, D.D., editor, Vertebrate paleontology in Utah: Utah Geological Survey Miscellaneous Publication 99-1, p. 151– 159.
- Gee, C.T., Dayvault, R.D., Stockey, R.A., and Tidwell, W.D., 2014, Greater palaeobiodiversity in conifer seed cones in the Upper Jurassic Morrison Formation of Utah, USA: Palaeobiodiversity and Palaeoenvironments, v. 94, no. 2, p. 363–375.
- Gee, C.T., Sprinkel, D.A., Bennis, M.B., and Gray, D.E., 2019, Silicified logs of *Agathoxylon hoodii* (Tidwell et Medlyn) comb. nov. from Rainbow Draw, near Vernal, Utah, and their implications for conifer forests in the Upper Jurassic Morrison Formation: Geology of the Intermountain West, v. 6, p. 77–92.
- Greenhalgh, B.W., and Britt, B.B., 2007, Stratigraphy and sedimentology of the Morrison–Cedar Mountain Formation boundary, east-central Utah, *in* Willis, G.C., Hylland, M.D., Clark, D.L., and Chidsey, T.C., Jr., editors, Central Utah–diverse geology of a dynamic landscape: Utah Geological Association Publication 36, p. 81–100.
- Gregson, J.D., Chure, D.J., and Sprinkel, D.A., 2010, Geology and paleontology of Dinosaur National Monument, Utah–Colorado, *in* Sprinkel, D.A., Chidsey, T.C., Jr., and Anderson, P.B., editors, Geology of Utah's parks and monuments: Utah Geological Association Publication 28 (third edition), p. 161–192.
- Hansen, W.R., 1986, History of faulting in the eastern Uinta Mountains, Colorado and Utah, *in* Stone, D.S., editor, New interpretations of northwest Colorado geology: Rocky Mountain Association of Geologists, p. 5–17.
- Hansen, W.R., Rowley, P.D., and Carrara, P.E., 1983, Geologic map of Dinosaur National Monument and vicinity, Utah and Colorado: U.S. Geological Survey Miscellaneous Investigations Series Map I-1407, 1 plate, scale 1:50,000.
- Hasiotis, S.T., 2004, Reconnaissance of Upper Jurassic Morrison Formation ichnofossils, Rocky Mountain region, USA—paleoenvironmental, stratigraphic, and paleoclimate significance of terrestrial and freshwater ichnocoenoses: Sedimentary Geology, v. 167, p. 177–268.
- Hintze, L.F., Willis, G.C., Laes, D.Y.M., Sprinkel, D.A., and Brown, K.D., 2000, Digital geologic map of Utah: Utah Geological Survey Map 179DM, compact disc, 17 p., scale 1:500,000.
- King, R.J., and Merriam, D.F., 1969, Origin of the "Welded Chert," Morrison Formation (Jurassic), Colorado: Geological Society of America Bulletin, v. 80, no. 6, p. 1141–1148.
- Kirkland, J.I., 2007, Redefining the Jurassic-Cretaceous contact in east-central Utah [abs.]: Geological Society of America Abstracts with Programs, v. 39, no. 5, p. 16.
- Kirkland, J.I., Cifelli, R.L., Britt, B.B., Burge, D.L., DeCourten, F., Eaton, J.G., and Parrish, J.M., 1999, Distribution of vertebrate faunas in the Cedar Mountain Formation, east-central Utah, *in* Gillette, D.D., editor, Vertebrate paleontology in Utah: Utah

Geological Survey Miscellaneous Publication 99-1, p. 201-218.

- Kirkland, J.I., Ludvigson, G.A., Gonzalez, L., Joeckel, R.M., and Madsen, S.K., 2003, Correlating Early Cretaceous dinosaur sites using stratigraphic trends in ¹³C from pedogenic carbonates—an example from the Cedar Mountain Formation [abs.]: Journal of Vertebrate Paleontology, v. 23, no. 3, p. 67A.
- Kirkland, J.I., and Madsen, S.K., 2007, The Lower Cretaceous Cedar Mountain Formation, eastern Utah—the view up an always interesting learning curve, *in* Lund, W.R., editor, Field guide to excursions in southern Utah: Utah Geological Association Publication 35, p. 1–108.
- Kirkland, J.I., Madsen, S.K., Hunt, G., J., Waanders, G., and Sprinkel, D.A., 2011, Contact, ages, and correlation of Lower Cretaceous strata on the north side of the Uinta Basin, northeastern Utah [abs.]: Geological Society of America Abstracts with Programs, v. 43, no. 4, p. 2.
- Kirkland, J.I., Suarez, M., Suarez, C., and Hunt-Foster, R.K., 2016, The Lower Cretaceous in east-central Utah—the Cedar Mountain Formation and its bounding strata: Geology of the Intermountain West, v. 3, p. 101–228.
- Kjemperud, A.V., Schomacker, E.R., and Cross, T.A., 2008, Architecture and stratigraphy of alluvial deposits, Morrison Formation (Upper Jurassic), Utah: American Association of Petroleum Geologists Bulletin, v. 92, no. 8, p. 1055–1076.
- Ludvigson, G.A., Gonzalez, L.A., Kirkland, J.I., and Joeckel, R.M., 2003, A mid-Cretaceous record of carbon isotope excursions in palustrine carbonates of the Cedar Mountain Formation of Utah—marine-terrestrial correlation of Aptian-Albian oceanic anoxic events 1a, 1b, and 1d 9 [abs.]: The 3rd International Limnogeology Congress Abstract Volume, p. 169.
- Ludvigson, G.A., Joeckel, R.M., Murphy, L.R., Stockli, D.F., González, L.A., Suarez, C.A., Kirkland, J.I., and Al-Suwaidi, A., 2015, The emerging terrestrial record of Aptian-Albain global change: Cretaceous Research, v. 56, p. 1–24.
- Morgan, S.K., Lindsay, B.W., and Hoffman, A.P., 2012, Geologic trail guide for Escalante State Park, Utah, *in* Anderson, P.B., and Sprinkel, D.A., editors, Geologic road, trail, and lake guides of Utah's parks and monuments: Utah Geological Association Publication 29 (third edition), p. 8.
- Peterson, F., 1980, Sedimentology of the uranium-bearing Salt Wash Member and Tidwell unit of the Morrison Formation in the Henry and Kaiparowits Basins, Utah, *in* Picard, M.D., editor, Henry Mountains symposium: Utah Geological Association Publication 8, p. 305–322.
- Peterson, F., 1988, Stratigraphy and nomenclature of Middle and Upper Jurassic rocks, western Colorado Plateau, Utah and Arizona: U.S. Geological Survey Bulletin 1633-B, p. B17–B56.
- Peterson, L.M., and Roylance, M.M., 1982, Stratigraphy and depositional history of the Upper Jurassic Morrison Formation near Capitol Reef National Park: Brigham Young University

Geology Studies, v. 29, no. 2, p. 1-12.

- Pipiringos, G.N., and O'Sullivan, R.B., 1978, Principal unconformities in Triassic and Jurassic rocks, western interior United States—a preliminary survey: U.S. Geological Survey Professional Paper 1035-A, 29 p., 1 plate.
- Sprinkel, D.A., 2006, Interim geologic map of the Dutch John 30' x 60' quadrangle, Daggett and Uintah Counties, Utah, Moffat County, Colorado, and Sweetwater County, Wyoming: Utah Geological Survey Open-File Report 491DM, compact disc, GIS data, 3 plates, scale 1:100,000.
- Sprinkel, D.A., 2007, Interim geologic map of the Vernal 30' x 60' quadrangle, Uintah and Duchesne Counties, Utah, Moffat and Rio Blanco Counties, Colorado: Utah Geological Survey Open-File Report 506DM, compact disc, GIS data, 3 plates, scale 1:100,000.
- Sprinkel, D.A., Madsen, S.K., Kirkland, J.I., Waanders, G., and Hunt, G.J., 2012, Cedar Mountain and Dakota Formations around Dinosaur National Monument—evidence of the first incursion of the Cretaceous Western Interior Seaway into Utah: Utah Geological Survey Special Study 143, 20 p., 7 appendices.
- Stokes, W.L., 1952, Lower Cretaceous in Colorado Plateau: American Association of Petroleum Geologists Bulletin, v. 36, no. 9, p. 1766–1776.
- Stone, D.S., 1993, Tectonic evolution of the Uinta Mountains—palinspastic restoration of a structural cross section along longitude 109°15', Utah: Utah Geological Survey Miscellaneous Publication 93-8, 19 p.
- Tidwell, W.D., and Medlyn, D.A., 1993, Conifer wood from the Upper Jurassic of Utah, USA-Part II—*Araucarioxylon hoodii* sp. nov.: The Palaeobotanist, v. 42, no. 1, p. 70–77.
- Turner, C.E., and Fishman, N.S., 1991, Jurassic Lake T'oo'dichi-a large alkaline, saline lake, Morrison Formation, Colorado Plateau: Geological Society of America Bulletin, v. 103, no. 4, p. 538–558.
- Turner, C.E., and Peterson, F., 1999, Biostratigraphy of dinosaurs in the Upper Jurassic Morrison Formation of the Western Interior, U.S.A., *in* Gillette, D.D., editor, Vertebrate paleontology in Utah: Utah Geological Survey Miscellaneous Publication 99-1, p. 77–114.
- Turner, C.E., and Peterson, F., 2004, Reconstruction of Upper Jurassic Morrison Formation extinct ecosystem—a synthesis: Sedimentary Geology, v. 167, p. 309–355.



APPENDIX

	NERS DRAW SECTION (SOUTHWEST OFFSET)	
Alo SE	neral area of the <i>Camptosaurus</i> Site ong the K Ranch Road along an unnamed tributary of Miners Draw, south of Blue Mountain Plateau 1/4 SW1/4 section 3, T. 6 S., R 25 E., Uintah County, Utah rnal 1:100,000, Snake John Reef 1:24,000	
Sec	tion measured by Douglas A. Sprinkel, Mary Beth Bennis, and Dale E. Gray; October 22, 2013	
	0°19.603', W109°5.350' (NAD83/WGS84, UTM 12: 662333 easting, 4465775 northing); offset southward of lower banded subunit (unit 17 of north section); elevation 1718 m; dip direction 328°, dip 7°	l along
DE	SCRIPTION THICKNESS (
BI	Interva Interva	al Tota
10.	conglomerate, light brownish-gray, poorly sorted, planar bedding, black chert pebbles to obles, massive weathering, forms a resistant cap on Morrison Formation	NN
M	DRRISON FORMATION	
	USHY BASIN MEMBER	
	per gray part Covered with abundant Buckhorn Conglomerate debris, measured to base of first	
0	conglomerate bed	9 86.
8.	Sandstone, light-gray (unweathered) that weathers to light brownish-gray, fine-grained with coarse-grained beds, moderately well sorted, calcareous, mud rip-ups at the base of coarse-	0 51
7.	grained beds, slightly cross-bedded	9 71.2
/.	gray, popcorn weathering, calcite veins weathering out on slope	3 68.8
То	tal upper gray unit	
Lo	wer banded unit	
6.	Siltstone to silty sandstone, alternating greenish-gray and reddish-brown, contains thin	
	resistant fine-grained sandstone, resistant sandstone 5 to 10 cm thick, unit is slope-forming,	
	scattered manganese and carbonate nodules on slope	
5. Та	Silty sandstone, light brownish-gray, very fine grained, forms slope, poorly exposed	
	tal Brushy Basin Member	
S۵	LT WASH MEMBER (incomplete; base of member is covered); dip direction 190°, dip 17°	
4.	Sandstone, brownish-gray, coarse-grained, poorly to moderately sorted, subangular to	5 22.3
3.	subrounded, 1% accessory grains of orange and black, highly cross-bedded	
2.	Silty sandstone, light greenish-gray to brownish-gray, very fine grained and slightly clay rich, no discernable sedimentary features, weakly cemented, mostly slope covered, and poorly	0 11.
	exposed, contains large fossil log that weathers out in relief, azimuth of log direction is 255°, log is 3.0 m above the base of unit 2	3 5.8
1.	Sandstone, light-gray, fine- to medium-grained, subrounded, moderately well sorted, planar cross-bedding, forms low ledge; paleocurrent measurement 220°, 130°, 170°, 230°, 240°, 220°,	2 3.
	and 290°	5 1.
	Base of Salt Wash Member is covered	
То	tal Salt Wash Member (incomplete)	22.

APPENDIX

MINERS DRAW CREEK SECTION (MIDDLE OFFSET)

Along the K Ranch Road along an unnamed tributary of Miners Draw, south of Blue Mountain Plateau NW1/4 NE1/4 section 3, T. 6 S., R 25 E., Uintah County, Utah

Vernal 1:100,000, Snake John Reef 1:24,000

Section measured by Douglas A. Sprinkel, Mary Beth Bennis, and Dale E. Gray; October 22, 2013 N 40°20.086', W109°5.034' (NAD83/WGS84, UTM 12: 662761 easting, 4466677 northing) with offset southwest along top of lower banded part (unit 17) that underlies upper gray part of Brushy Basin Member; see section and coordinates below; elevation 1755 ft; dip direction 328°, dip 7°

DESCRIPTION THIC		ETERS)
	Interval	Total
MORRISON FORMATION		
BRUSHY BASIN MEMBER (incomplete)		
Upper gray unit		
18. Claystone, mudstone, and siltstone interval, medium-gray (unweathered) and weathers light-		
gray, popcorn weathering, calcite veins weathering out on slope		NM
Lower banded part		
17. Siltstone, reddish-gray, interbedded thin resistant (but subdued) sandstone beds,		
approximately 5 to 10 cm thick		17.0
16. Mudstone, claystone, and silty mudstone, dark greenish-gray with alternating reddish-gray,		
forms slope, popcorn weathering, intervals of calcium carbonated nodules weathering out on		
slope, iron manganese zone	0.3	2.9
15. Iron manganese zone	0.3	2.6
14. Siltstone to silty mudstone, medium greenish-gray, slightly fissile, calcareous, forms slope	2.0	2.3
13. Calcrete, calcium carbonate densely cemented with rounded coarse sand grains	0.3	0.3
Total Brushy Basin Member (lower banded unit)	•••••	17.0
SALT WASH MEMBER		
12. Siltstone, greenish-gray to dark reddish-gray, mottled, slightly clayey, slightly slope-forming,		
pseudo popcorn weathering		78.3
11. Sandstone, light-gray (unweathered) and weathers medium-brown, very fine grained,		
subangular to subrounded, scattered dark grains, well-sorted, laminated (bedding parallel		
laminations), cross-bedded, calcareous, forms subdued resistant ledge	0.7	75.7
10. Sandstone, brownish-gray (like unit 8), fine-grained, slope covered, contains a 0.8 m thick		
iron manganese limonitic zone that is about 2.3 m from base of unit	10.0	75.0
9. Sandstone, similar to unit 4, resistant and ledge-forming, scrappy wood, slopes below bare		
scrappy bone and wood	3.6	65.0
8. Sandstone, brownish-gray, coarse-grained, moderately to poorly sorted, cross- laminated,		
calcareous, resistant ledge-forming		61.4
7. Sandstone, same as unit 4, but forms slope	4.5	52.0
6. Sandstone, brownish-gray, poorly sorted, coarse-grained, graded, fining up, cross-bedded		
like unit 4, resistant ledge-forming	0.9	47.5
5. Sandstone, same as unit 4 but more slope forming	5.2	46.6
4. Sandstone, light brownish-gray, coarse-grained, poorly sorted, clasts are subangular to		
subrounded, graded, fining up, cross-bedded, calcareous, abundant reddish-colored chert,		
limestone clasts, resistant ledge-forming	2.6	41.4
3. Sandstone, greenish-gray, very fine grained, subrounded, well-sorted, calcareous, slope-		
forming, more resistant in the top 0.8 m	2.3	38.8
2. Silty sandstone, medium reddish-gray, very fine grained, subrounded, some clay, calcareous,		
weathers to smooth slopes		36.5
•		

APPENDIX

	scale planar cross-bedding, massive weathering, I Salt Wash Member		2 7
MIN	ERS DRAW SECTION (NORTHEAST OFFSET) — Tidwell and Windy Hill Members		
Alor JW	g the K Ranch Road along an unnamed tributary of Miners Draw, south of Blue Mountain Pl 1/4 NE1/4 section 3, T. 6 S., R 25 E., Uintah County, Utah	ateau	
	al 1:100,000, Snake John Reef 1:24,000		
J 40	on measured by Douglas A. Sprinkel, Mary Beth Bennis, and Dale E. Gray; June 12, 2017 °20.07342', W109°05.00.312' (NAD83/WGS84, UTM 12: 662894.01 easting, 4466657.27 north m; dip direction 325°, dip 6°	ning); elevati	ion
DES	CRIPTION THI	CKNESS (M	IET.
		Interval	Т
	RRISON FORMATION		
	Γ WASH MEMBER (measured in middle offset section)		
	andstone, light brownish-gray to very light gray, fine-grained, abundant large-scale planar		
nd	rough cross-beds, very thickly bedded	••••••	
יחוי	WELL MEMBER		
	Siltstone as in unit 9; lumpy siltstone and sandstone as unit 10 but bioturbated	0.5	
	Sandstone as in this brownish-gray to light greenish-gray, fine-grained, well-sorted, parallel		
	bedded		
	Siltstone, reddish-brown with light greenish-gray mottling, ripple laminated with some soft-		
	sediment deformation, some mud rip-up clasts	0.6	
	Sandstone, light greenish-gray, fine-grained, lumpy, bioturbated		
	Sandstone as unit 6 but forms ledges; interbedded shale as in unit 5		
	Sandstone, very light yellowish-brown, fine-grained, friable, forms slope		
	Shale, dark-gray, fissile, forms slope		
	Sandstone, light yellowish-brown, very fine grained, forms slope	1.4	
	Siltstone, light-gray, thinly bedded, forms slope	0.8	
•	Chert, pink, botryoidal, replaced calcite or gypsum forms base of Tidwell Member	1.1	
ota	l Tidwell Member		I
VIN	DY HILL MEMBER		
	Siltstone and sandstone-interbedded; siltstone, light-gray, thin-bedded, small-scale ripples;		
	sandstone, light-gray to light greenish-gray, fine-grained, well-sorted, abundant glauconite		
	with some black accessory grains, thin-bedded, rippled		
ota	l Windy Hill Member		
יזיד			
	MP FORMATION (REDWATER MEMBER) estone, light-gray to greenish-gray, finely crystalline (sparite), sandy, glauconitic, rippled		
,11110	stone, nght-gray to greenish-gray, intery crystalline (sparite), sandy, grauconitic, rippied	••••••	
IM	= not measured		
'ota	l Brushy Basin Member (south offset section)		
	I Salt Wash Member (north section)		
	l Tidwell Member		i

APPENDIX

RAINBOW DRAW SECTION

Measured west of Wagon Bench road along east side of Rainbow Draw NW1/4NW1/4 section 24, T. 3 S., R 24 E., Uintah County, Utah Dutch John 1:100,000, Island Park 1:24,000 Salt Wash Member section measured by Douglas A. Sprinkel, Mary Beth Bennis, Dale Gray, and Larry R. Edwards; October 23, 2013 N 40°33.065, W109°10.850 (NAD83/WGS84, UTM 12: 654032 easting, 4490515 northing); elevation 1707 m Tidwell and Windy Hill Members section measured by Douglas A. Sprinkel, Mary Beth Bennis, and Dale Gray; November 20, 2014 N 40°33.136, W109°10.813 (NAD83/WGS84, UTM 12: 654081 easting, 4490648 northing); elevation 1724 m; dip direction 263°, dip 5°

DESCRIPTION T	HICKNESS (M	IETER)
	Interval	Total
MORRISON FORMATION (INCOMPLETE)		
SALT WASH MEMBER (incomplete)		
11. Sandstone, light-gray, medium- to coarse-grained, subangular to subrounded, moderate	ly	
well sorted, approximately 30% accessory grains (equal black, orange and yellow), for	ns	
resistant ledges through slope, thick- to medium-bedded, cross-bedded	NM	
10. Siltstone, light-gray to light greenish-gray becoming mostly reddish-brown at top, for	ns	
slope, channel sandstone within unit not along the line of section; channel sandstone is 9	m	
long and maximum 1.5 m thick, channel sandstone, light-gray, very fine to fine-graine	d,	
subrounded to subangular, well sorted, contains 5% accessory grains, mostly black with sor	ne	
orange		42.06
9. Sandstone and siltstone, light to medium greenish-gray, fine- to very fine grained, we	11-	
sorted, subrounded, less than 1% orange and dark accessory grains, poorly cemented, friab	le,	
forms slope, scattered fossil wood weathering out on slope; fossil log segment possibly in pla	ce	
along section at 8.8 m from base of unit 10 (2 m above base of unit 9 and 22.76 m above t	he	
base of the Salt Wash Member); fossil log site 1 is 1.9 m below base of unit 10 (8.9 m abo	ve	
base of unit 9 and 29.66 m above base of the Salt Wash Member)		31.56
8. Siltstone, mottled reddish-gray to greenish-gray, fine-grained, well-sorted, beddin	ng	
indistinct, forms slope	1.5	20.76
7. Sandstone, same as unit 4 but well cemented	0.06	19.26
6. Sandstone, medium greenish-gray, well-sorted, fine-grained, subrounded, calcareous	2.7	19.2
5. Mudstone, dark greenish-gray, silty, slightly clayey, slightly micaceous, fissile, calcareous	1.3	16.5
4. Sandstone, same as Unit 1 but poorly exposed, forms slope		15.2
3. Sandstone, very light gray, very fine grained, well-sorted, less than 1% dark accessory grain	18,	
calcareous, medium- to thin-bedded, tabular-bedded, small planar cross-bedding, sor	ne	
ripple laminations	1.5	1.5
Total Salt Wash Member		42.06
TIDWELL MEMBER; dip direction 233°, dip 6°		
2. Siltstone and sandstone (poorly exposed); siltstone light brownish-gray, forms slop	ve;	
sandstone, light-gray, fine-grained, well-sorted, abundant pink botryoidal chert and sparse	ly	
glauconitic, calcareous, medium to thin bedded, tabular-bedded, small-scale cross-beddir	ıg,	
symmetrical ripples; forms resistant ledges		17.1
Total Tidwell Member		17.1

APPENDIX

WI	INDY HILL MEMBER; dip direction 233°, dip 6°		
1.	Siltstone, mudstone, and limestone (calcarenite) mostly covered; siltstone and mudstone,		
	greenish-gray, forms slope; limestone, sandy, light greenish-gray, fine-grained, well-sorted,		
	sparsely glauconitic, calcareous, thin-bedded, tabular-bedded, small-scale cross-bedding,		
	ripples; forms resistant ledges	20.4	
Total Windy Hill Member			
TOTAL MORRISON FORMATION (INCOMPLETE)			
RE	DWATER SHALE MEMBER OF STUMP FORMATION: Limestone (calcarenite), light		

brownish-gray to greenish-gray, fine-grained, scattered ooids to oolitic, pelecypod shell hash NM

NM=not measured

Total Brushy Basin Member (south offset section)	NM
Total Salt Wash Member (incomplete)	42.06
Total Tidwell Member	17.1
Total Windy Hill Member	20.4
TOTAL MORRISON FORMATION (INCOMPLETE SECTION)	79.56